

Cambridge IGCSE[™]

GEOGRAPHY 0460/41

Paper 4 Alternative to Coursework

October/November 2022

INSERT 1 hour 30 minutes

INFORMATION

- This insert contains additional resources referred to in the questions.
- You may annotate this insert and use the blank spaces for planning. Do not write your answers on the insert




Table 1.1 for Question 1
World's largest diamond mines

mine location	country	percentage (%) of reserves
Aikhal	Russia	14
Jwaneng	Botswana	13
Udachny	Russia	13
Nyurba	Russia	11
Orapa	Botswana	11
Catoca	Angola	11
Ekati	Canada	9
Venetia	South Africa	7
Lomonosov	Russia	6
Mir	Russia	5

Fig. 1.2 for Question 1

Jwaneng mine, Botswana



Fig. 1.3 for Question 1

Resident questionnaire

We are doing a survey about the local mine as part of our Geography fieldwork. Please will you answer the following questions?
1. What do you think are the benefits of Jwaneng mine?
2. What do you think are the disadvantages of Jwaneng mine?
2. What do you think are the disadvantages of Jwaneng mine?

Table 1.2 for Question 1

Answers to question 1

What do you think are the benefits of Jwaneng mine?

benefits of the mine	number of answers
employment	76
medical facilities	44
shops	30
education facilities	32
recreation facilities	20
aeroplane runway and roads	15

Table 1.3 for Question 1

Answers to question 2

What do you think are the disadvantages of Jwaneng mine?

disadvantages of the mine	number of answers
noise from blasting	70
dust	55
traffic from the mine	34
noise from machinery	29
waste tips	14

5

Fig. 1.6 for Question 1

Sites of bi-polar analysis

Content removed due to copyright restrictions.

Fig. 1.7 for Question 1

Students' guidance sheet

	bi-polar score			
type of pollution	4	3	2	1
noise from blasting	too loud to have a conversation	loud noise	faint noise	no noise
dust	too dusty to see	very dusty	little dust visible	no dust
fumes from machinery and vehicles	unpleasant to breathe in	strong fumes	some fumes	no fumes
noise from machinery	too loud to have a conversation	loud noise	faint noise	no noise
visual eyesore	waste tips dominate the landscape	waste tips cover much land	some waste tips	unspoilt landscape

Table 1.4 for Question 1

Students' bi-polar analysis scores

	fieldwork site 1	fieldwork site 2	fieldwork site 3	fieldwork site 4	fieldwork site 5
type of pollution	in Jwaneng town	at the main roundabout	at the bend in the road	at the mine entrance	at the pit
noise from blasting	2	2	3	3	4
dust	2	3	3	4	4
fumes from machinery and vehicles	2	3	3	3	3
noise from machinery	1	2	2	3	4
visual eyesore	2	2	3	3	4
total	9	12	14	16	19

Table 1.5 for Question 1

Where 20 workers lived before coming to work at the mine

worker number	place where they lived	
1	Orapa	
2	Francistown	
3	Gaborone	
4	Werda	
5	Hukuntsi	
6	Tshabong	
7	Gaborone	
8	Orapa	
9	Ghanzi	
10	Mafikeng	
11	Lobatse	
12	Lichtenburg	
13	Zeerust	
14	Gaborone	
15	Kanye	
16	Kanye	
17	Johannesburg	
18	Gaborone	
19	Molepolole	
20	Tshabong	

Fig. 2.1 for Question 2

Fact file

Acid Rain

- Sulfur dioxide and nitrogen oxide are produced by human activity.
- The biggest sources of acid rain are coal-fired power stations, factories and vehicles.
- These polluting gases rise into the atmosphere and react with water molecules in the atmosphere.
- This makes the water molecules become weak acid that later falls as acid rain.
- The acidic water droplets are blown by the prevailing wind so the effects of acid rain occur in different areas from where the gases are created.
- The strength of acid rain is measured on the pH scale.

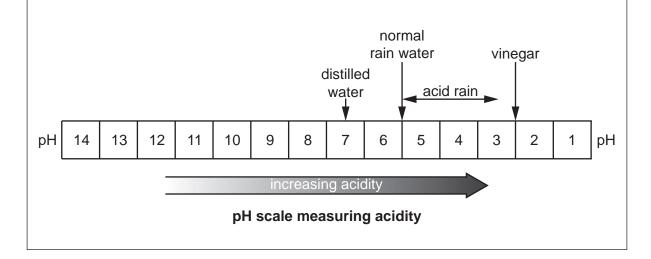


Fig. 2.2 for Question 2

Sketch map of the urban area where the students live

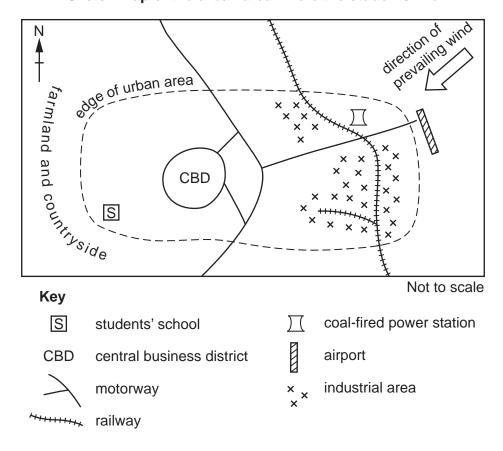


Fig. 2.3 for Question 2

Instrument for measuring rainfall



Fig. 2.4 for Question 2

Equipment for measuring pH of water



Fig. 2.5 for Question 2

Data log of ten days during the recording period

date	direction wind is blowing from	rainfall (mm)	pH value of rainfall
2 April 2019	east	0	not recorded
3 April 2019	south-east	12	5.0
22 April 2019	north	0	not recorded
23 April 2019	north-east	5	4.4
15 May 2019	west	0	not recorded
16 May 2019	west	4	5.6
6 June 2019	north	18	4.6
7 June 2019	north-east	15	4.7
26 July 2019	east	6	4.9
27 July 2019	north-east	9	4.6

Table 2.1 for Question 2

Results of students' measurements for Hypothesis 1

direction from which wind is blowing	number of days wind comes from this direction	average pH reading of rainfall
north	18	4.5
north-east	23	4.4
east	17	4.6
south-east	16	4.9
south	8	5.2
south-west	3	5.5
west	2	5.6
north-west	7	5.2

Table 2.2 for Question 2

Results of students' measurements for Hypothesis 2

number of dry days before rainfall	average pH reading of rainfall on the day after the days with no rainfall
0	5.5
1	5.1
2	5.4
3	5.7
4	5.0
5	5.1
6	4.3
7	5.0
8	4.8
9	4.4

15

BLANK PAGE

16

BLANK PAGE

The boundaries and names shown, the designations used and the presentation of material on any maps contained in this question paper/insert do not imply official endorsement or acceptance by Cambridge Assessment International Education concerning the legal status of any country, territory, or area or any of its authorities, or of the delimitation of its frontiers or boundaries.

Permission to reproduce items where third-party owned material protected by copyright is included has been sought and cleared where possible. Every reasonable effort has been made by the publisher (UCLES) to trace copyright holders, but if any items requiring clearance have unwittingly been included, the publisher will be pleased to make amends at the earliest possible opportunity.

To avoid the issue of disclosure of answer-related information to candidates, all copyright acknowledgements are reproduced online in the Cambridge Assessment International Education Copyright Acknowledgements Booklet. This is produced for each series of examinations and is freely available to download at www.cambridgeinternational.org after the live examination series.

Cambridge Assessment International Education is part of Cambridge Assessment. Cambridge Assessment is the brand name of the University of Cambridge Local Examinations Syndicate (UCLES), which is a department of the University of Cambridge.